2024 Budget Presentation

Toronto and Region Conservation Authority

Presented by: John MacKenzie, Chief Executive Officer



TRCA by the numbers - Peel Region

20, 305 ha

Regulated area in Peel Region

538, 700


Overall conservation area visitors in Peel Region (2022)

3, 990 ha

Total TRCA
landholdings in
Peel Region
under
management
including 163
km owned trails

19,400


Residents
engaged in
environmental
programs (2022)



Flood

Mandated to minimize loss of life and property, achieved through integrated work:

- Flood Forecasting and Warning Centre
- Flood Control Infrastructure
- Remediation Projects & Public Awareness
- Assessments: Flood Vulnerable Roads & Crossing Hydraulic Capacity, Peel Ditches
- Etobicoke Creek Hydrology and Flood Plain Mapping Update
- Maintenance: Claireville Dam, Mimico Malton Channel



Erosion

Protecting life and property from the hazards of erosion and slope instability.

Implementation of bank stabilization and/or sanitary infrastructure protection:

- 4 sites at Hazelwood Park (Brampton)
- 5 sites at Crawley Park (Brampton)
- 2 sites at Derry Greenway (Mississauga)

Planning and design of 2 sites for future implementation:

- Jayfield Park (Brampton)
- Carabram Park (Brampton)
- 5 Municipal Class Environmental Assessments



Greenspaces

Greenspaces protect the environment while allowing users safe and meaningful access to nature and active transportation choices through trails.

- Claireville South Multi-use Trail new bridge design (Brampton)
- Albion Hills Master Plan implementation (Caledon)
- Etobicoke Creek Trail Connection via Orchard Heights Park Bridge (Mississauga)
- 200 km trails at conservation parks and lands maintained



Watershed Planning

Watershed Plans are the basis for effective, data-driven and informed land use decisions for many stakeholders.

- Etobicoke Creek Watershed Plan (Caledon, Brampton, Mississauga)
- Humber River Watershed Plan (Caledon, Brampton, Mississauga)
 - Future land use and climate change impact analysis stage
- Watershed and Ecosystems Reporting Hub track watershed plan implementation progress



Knowledge

Conservation authority planning and knowledge protects property, people & investments through safe, suitable and science-backed development decisions.

- Operate 12 real-time stream and precipitation gauge stations, 5 remote stream, 3 precipitation gauges
- Collect monthly water quality samples at 51
 Surface Water Quality stations (13 Provincial Water Quality Monitoring sites)
- Credit Valley, Toronto and Region and Central Lake Ontario (CTC) Source Protection Plan implementation
- Update Toronto and Region Source Protection Authority (TRSPA) Assessment Report



Hazard Risk Management

Required planning and development for resilient communities.

Planning Act, Environmental Assessment Act Commenting Role - the latest watershed science and technical information to inform:

- Official Plan and Zoning By-law updates
- Planning and development applications
- Special Policy Area Reviews
- Infrastructure projects
- Minister's Zoning Orders

TRCA Regulatory Permitting Role

- Annual updates to regulation mapping
- Update TRCA policies, procedures & guidelines to reflect Conservation Authorities Act amendments & regulations

Caledon **Brampton** Mississauga

Sustainable Development

Supporting development and growth for tomorrow's needs.

Responsive Planning and Permitting role:

- Consistently meet / exceed permit issuance guidelines (87% in 2022)
- Ontario Land Tribunal (OLT) hearings

Significant regional infrastructure expertise:

 Early / on time for 85-90% regional projects, inc. McVean Sewer Pumping Station Expansion in Claireville CA

Ensuring infrastructure minimizes impacts to the natural environment, maximizes community benefits



Restoration

Healthy land makes for healthy communities.

Eastbourne Park (Brampton)

- channel naturalization construction
- 500m of stream restoration planting

New Albion Lands (Caledon)

- 4 wetlands + 1-2 ha meadow planting
- 12 hectares phased meadow planting

Emancipation Park (Brampton)

Wetland pockets + 1-2 ha planted

Paul Coffey Park (Mississauga)

Invasives management, wetland restoration



Education

An informed and engaged community on environmental issues fosters sustainable citizenship and community connections.

- Notable programs: EcoSchools, Environmental Leaders of Tomorrow Program, Community Education in Peel Spaces, Conservation Youth Corp, Peel Children's Water Festival, Girls Can Too, Multicultural Connections Program
- New opportunities for residents:
 - Claireville Nature Centre with yearround programs (Brampton)
 - Enhanced programming at Albion Hills (Caledon)



Industry

Helping leading-edge companies and municipalities innovate through partnerships, technology research and outreach.

Sustainable Technologies Evaluation Program (STEP):

 Green Infrastructure and low-carbon technologies like permeable pavement & heat pumps

Partners in Project Green (PPG):

- Futureproof Your Fleet
- Corporate Flood and Heat Risk




Stewardship

TRCA has a long history of restoration and community engagement expertise — enhancing natural environments, improving community connections and wellbeing.

- Urban renewal and climate action at a community scale via Sustainable Neighbourhood Action Plans (SNAPs): Bramalea, West Bolton, Malton
- Ongoing ALUS Peel Pilot to support agricultural best management practices
- Local events bring communities together: plantings, clean-ups, invasive removals, habitat enhancements and more

Leveraging Peel Investments

New Trails



Wetland Plantings



Meeting User Needs



PLANNING FOR THE 2024 BUDGET

Peel's Portion, \$000

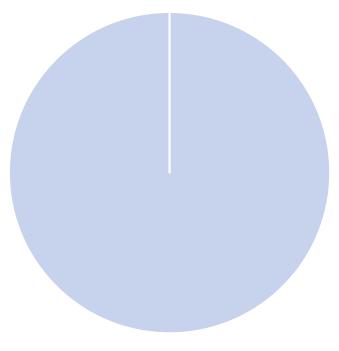
Toronto & Region Conservation Authority (TRCA) 2024 Proposed Budget Summary

Funding Source	2023 * Approved Budget	2024 Proposed Budget	Budget Variance 2023 vs. 2024 \$ %	
Operating (General Levy) Category 1: Mandatory	\$2,105	\$2,168	\$63	3.0%
Operating (General Levy) Category 2: Non-Mandatory	\$-	\$-	\$-	0%
Capital (Special Levy) Category 1: Mandatory	\$7,579	\$7,768	\$189	2.5%
Capital (Special Levy) Category 2: Non-Mandatory	\$10,470	\$10,762	\$292	2.8%
TOTAL	\$20,154	\$20,698	\$544	2.7%
Provincial Funding Impact	\$400	\$400 0%	\$0 0%	\$0 0%

^{*}The 2023 Approved Budget has been identified as Categories 1 & 2 for comparison purposes Category 3: CA determined Programs & Services were not identified Note: Numbers may not add up due to rounding

\$2.2M Category 1 and 2 Impacts

TRCA General Levy (Operating)



Category 1: Mandatory, \$2.2 M, 100%

2024 Budget Pressures – General Levy

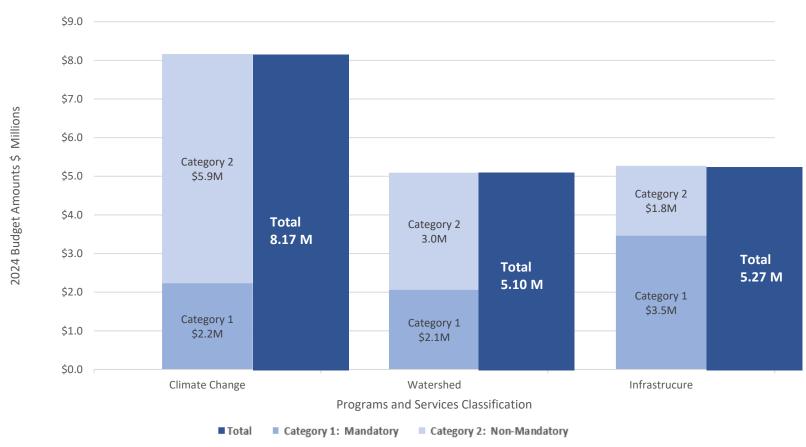
Peel's Portion, \$000

2023 Approved General Levy:	\$2,105
COLA % • Cola 2024	\$63
Service Demand • Not Applicable	-
Cost Mitigation • Not Applicable	-
Other Pressures • Not Applicable	-
2024 Proposed General Levy:	\$2,168

Capital (Special Levy) O.Reg 404/22 Legislative Change Impacts

2024 TRCA Capital Budget: \$18.53M Category 1 and 2 Impacts

TRCA Capital (Special Levy)



2024 Budget Pressures – Special Levy

Peel's Portion, \$000

2023 Approved Special Levy:	\$18,049
Special Levy Project Funding Requests:	
 Watershed: Inflationary increases to support Flood Controls, Hazard Trees, Reforestation and Restoration 	\$117
 Climate Change: Inflationary increases to support Flood Remedial Works and Erosion Maintenance. 	\$236
 Infrastructure: Inflationary increases to support TRCA's Asset Management Plan and Conservation Land Planning 	\$128
Subtotal Special Levy	\$481
2024 Proposed Special Levy:	\$18,530

2024 Climate Change Risk Methodology

TRCA 2024 Proposed Budget Climate Change (CC)





Municipal Apportionment - General Levy

Municipal Funders	2023 CVA Apportionment %	2024 CVA Apportionment %	2024 Funding Increase \$ Diff % Change	
Region of Peel	11.73%	11.80%	63,145	3.0%
Adjala-Tosorontio	0.01%	0.01%	34	3.2%
Region of Durham	3.60%	3.61%	16,175	2.5%
City of Toronto	62.10%	62.03%	245,310	2.2%
Town of Mono	0.01%	0.01%	33	1.7%
Region of York	22.55%	22.55%	93,616	2.3%
TOTAL	100%	100%	\$418,313	2.3%

Risks in Achieving Council's Direction

- TRCA has applied a modest 2024 budget increase to both operating and capital levies, resulting in the risk of being unable to launch high priority projects, as listed in the slide that follows, titled "unmet needs". Any delay in implementing these priorities could result in deteriorating infrastructure in TRCA parks and lands, partly due to the impact of adverse climate.
- TRCA will continue to work with Peel staff regarding funding for mutually beneficial unmet needs projects.

PLANNING FOR THE

2024 BUDGET

Peel's Portion, \$000

Unmet Needs

Unmet Needs	Anticipated 10-Year Costs	Risks to Outcomes and Services
Palgrave Dam Major Maintenance	1,000	Palgrave Dam was originally constructed in the 1800's and was upgraded in the early 1980's. A recent Dam Safety Review determined that the dam required overtopping protection and improvements to the stop log system to meet current dam safety guidelines.
Claireville Dam Major Maintenance (wing wall and spillway)	5,000	A recent Dam Safety Review at Claireville Dam determined that the wing wall and spillway require upgrades to meet current dam safety requirement. The wing wall has settled and needs to be replaced. The spillway is too short to safely pass large floods and could fail during extreme events. Both components require extensive design and construction effort to bring this dam into compliance.
Claireville Dam Gate Maintenance Project	2,250	Claireville Dam was constructed in 1963 and the dam gates require upgrades to be able to maintain operability. Gates require corrosion protection, motor upgrades, hoist system refurbishment, and housing replacement.
Legacy Dam Decommissioning – Glen Haffy Upper and Lower Dam Extension	1,800	TRCA owns two historical/legacy dams (Glen Haffy Extension Upper Dam, Glen Haffy Extension Lower Dam) that do not meet current dam safety requirements. Their age and construction make it impossible, both technically and financially, to upgrade the dams. Due to the risk posed by these structures, the dams should be removed.
Albion Hills Field Centre Accessibility AODA	500	Albion Hills Field Centre is a residential education facility located within Albion Hills Conservation Area Park. Improvements to the walkway and front entrance of the centre are required to meet Accessibility for Ontarians with Disabilities Act requirements.

Efficiencies Implemented to Achieve Council Direction

- To reflect current fiscal pressures, Peel Region's contribution to TRCA's operating and capital budgets represents a 2.7% increase over 2023.
- TRCA continues to seek opportunities to leverage municipal funding to meet mutually beneficial outcomes through funding programs such as the Federal Government's Disaster Mitigation and Adaptation Fund and others. Opportunities exist to both lead and partner with stakeholders to meet matching requirements.

